


All India Council for Technical Education (A Statutory body under Ministry of HRD, Govt. of India)

Nelson Mandela Marg, Vasanth Kunj, New Delhi- 110 067 Phone : 011-2613 1576 – 78, 80 www. aicte-India.org


"DEVELOPED VILLAGE – DEVELOPED NATION"

SURVEY QUESTIONNAIRE


| S.No | General Information |
|------|---|
| 1. | Name of the Village |
| | Taluka |
| | District |
| | State |
| 2. | Name of the Parliamentary constituency |
| | Name of the Hon'ble Member of Parliament in the constituency |
| 3. | Name of the MLA |
| 4. | Name of District Magistrate (DM) or District Collector |
| 5. | Name and designation of the Head of Village |



| a | 2. Education R | lelated | |
|----|--|---------|--|
| 1. | Number and types of schools in the village (nursery/pre-primary/ primary/secondary/higher secondary) | | |
| 2. | Total number of students in different types of schools in the village | | |
| 3. | Total number of teachers in the schools | | |
| 4. | Is any college located in the village | | |
| 5. | If yes, Pl. mention the type and Name of the college/s in village | | |
| | If No, the distance of nearest college from the village | | |



| 3. Village Resources | | |
|----------------------|--|--|
| 1. | Total number of houses in the village | |
| 2. | Total population of the village | |
| 3. | Whether the village has a clean/pure drinking water facility | |
| 4. | Agricultural crops cultivated in the village | |
| 5. | Cottage industries /MSME present in the village | |
| 6. | Name of the nearest railway station and its distance | |
| 7 | Availability of Electricity in all houses | |
| 8. | Total hours of un interrupted power supply in the village | |
| 9. | Total lakes, rivers, ponds and wells in the village | |
| 10. | Whether the village has a functioning health centre | |
| 11. | Availability of Clinics/Dispensaries/ Hospital in the village; specify the type | |
| 12. | Whether the houses have proper sanitation facility? | |



| 13. | Whether Waste disposal mechanism available in the village? If yes, specify the type of mechanism adopted by the village | |
|-----|--|--|
| 14. | Whether motorized roads available within the village? If yes, specify in Kms | |
| 15. | Whether Banking system available in the village? If yes, specify | |
| 16. | Whether ATM facility available and in working condition?? If yes, specify the details | |
| 17. | Mode of cooking opted by the villagers- (Gas/Stove/Firewood etc) | |
| 18. | Telecommunication facilities (Mobile Connectivity, DTP Centers, Xerox Facilities etc) | |

| Name and signature of the head | d of the |
|--------------------------------|----------|
| institution | |
| | |

DETAILS OF STUDENTS PARTICIPATED IN THE SURVEY

| S.NO. | NAME OF THE STUDENT | CLASS/DIVISION | SIGNATURE |
|-------|---------------------|----------------|-----------|
| | | | |
| | | | |
| | | | |
| | | | |
| | | | |
| | | | |
| | | | |
| | | | |
| | | | |
| | | | |
| | | | |
| | | | |
| | | | |
| | | | |
| | | | |
| | | | |
| | | | |
| | | | |
| | | | |
| | | | |
| | | | |
| | | | |
| | | | |
| | | | |
| | | | |
| | | | |
| | | | |
| | | | |
| | | | |
| | | | |
| | | | |
| | | | |

| Name and signat | re of the head of | the |
|-----------------|-------------------|-----|
| institution | | |